

CONSULTANT TEAM

- RYAN CONKLIN PP AICP GISP- H2M- PROJECT MANAGER
- Paul Cancilla AICP- H2M Publicinput.com Lead
- Sanyogita Chavan PP AICP H2M- Planning Manager/ Advisor
- RICHARD SCHOMMER, JR. PE, PP, CME H2M-CIVIL ENGINEERING DEPARTMENT MANAGER
- VAST EXPERIENCE IN A WIDE RANGE OF TOPICS:
 - OPEN SPACE AND RECREATION PLANNING
 - Public Outreach Efforts
 - Environmental Resources Inventory
 - Resiliency Plans
 - Master Planning
 - Engineering and Environmental Review Record and Assessment



Public Workshop Summary Report

On May 1st, 2019, the Township of Pequannock held its Community Workshop for the development of the new Master Pian. The following document is a summary of the results of that workshop.

Pequannock Township Master Plan Public Participation Summary for the May 1st Community Workshop

On November 6th, 2019, the Township of Pequannock presented the survey results and preliminary recommendations of the ne Master Plan, The following document is the presentation.

Summary results of the survey presented at the November 6th meeting can be found here

Quick guide to using PublicInput.com

Creating an account - You have many choices when participating on the Publicinput.com page. You can choose to sign up with you existing Facebook, Twitter, or Google account, sign up with an email, or choose to participate anonymously.

Taking the survey – You can only take the survey once. Once you've submitted an asswer, the response is logged, but you can alway change it immediately or another time. The survey results will reflect any changes.

View results – Clicking on this function will display the question results based on everyone who has answered the question thus far, Making comments – All entered comments will default to being publicy visible. You can modily this setting by clicking on "Holpic under your comment. Note that we will not remove critical or negative comments unless they are defamatory, profane, or of "Holpic". Hiding comments – if you choose to hide your comments, only yourself and the project learn for the study can view your comment. A revealor with comments – You choose to hide your comments, only yourself and the project learn for the study can view your comment. A revealor with comments – You can replot to another participants comments you click on trainers below their comment to indicate you

approval or agreement with what they've said.

Flagging comments – If you think a comment is imnecessary, or disrespectful, you can "flag" it for review by the moderation to Any comments, or questiona? Email Pequanock@PublicInput.com

WHAT IS AN OPEN SPACE PLAN?

THE OPEN SPACE PLAN IS A GUIDING DOCUMENT DETAILING THE CONDITIONS, EXTENT, AND ACCESSIBILITY OF A MUNICIPALITY'S OPEN SPACE AND RECREATION FACILITIES. THE PLAN INCLUDES RECOMMENDATIONS TO MEET CURRENT AND FUTURE NEEDS OF RESIDENTS.

Strategy Plan

Strategy Party Priority Level Completed Year Completed

Strategy Category

1 Strategy Borough and/or partner Priority 2 year year

Priority 2 year

Goals and Objectives

Conditions Analysis

Public Input

Open Space Inventory

Needs Assessment

Recommendations and Implementation Goal is to have implementable recommendations and strategies

OVERARCHING GOALS PRESERVE, ENHANCE, EVOLVE

- PRESERVE THIS STRATEGY ACKNOWLEDGES THAT PLACES SUCH AS ENJOYABLE RESIDENTIAL NEIGHBORHOODS MAY NOT DESIRE SIGNIFICANT CHANGE AND THE PLAN SHOULD REFLECT THE PRINCIPLE THAT NOT ONLY SHOULD THESE PLACES BE RECOMMENDED AGAINST WHOLESALE CHANGE BUT SHOULD BE PROTECTED FROM IT.
- ENHANCE- AT THE SAME TIME, THERE ARE AREAS WHERE
 PARKS AND COMMUNITY FACILITIES GENERALLY REFLECT THE
 GOALS OF A COMMUNITY BUT NEED TO BE ENHANCED WITH
 MORE RECREATIONAL OPTIONS OR MORE MODERN
 OFFERINGS.
- EVOLVE- FINALLY, THERE MAY BE OPPORTUNITIES IN THE TOWNSHIP WHERE THE PLAN CAN LAY THE GROUNDWORK TO EVOLVE. IMPROVEMENT RECOMMENDATIONS THAT RECOGNIZE CHANGING RECREATIONAL DEMANDS AND AVAILABILITY OF PROPERTIES TO CONNECT OPEN SPACE AND RECREATIONAL FACILITIES CAN HELP MOVE THE TOWNSHIP FORWARD A DESIRED COHESIVE FASHION.

- ROBUST, INCLUSIVE, AND IMMERSIVE PUBLIC OUTREACH THROUGH PUBLICINPUT.COM
- PLAN THAT ACCURATELY REFLECT PUBLIC FEEDBACK BASED ON SURVEY RESULTS
- PROVIDE STRATEGIES WITH FUNDING MECHANISM IDENTIFICATION
- RESULT IN A PLAN THAT IS A USEFUL AND RESOURCEFUL WORKING DOCUMENT FOR STAFF AND RESIDENTS

KEY
GUIDANCE
COMMITTEES
STAKEHOLDERS
BOARDS AND
COMMISSIONS

PUBLIC

Open Space Plan Subcommittee-Driving Process

Community Stakeholders Group-Key Input

Open Space Committee

Planning Board and Governing Body

COMMUNITY INPUT-PARAMOUNT

SCOPE

Phase 1

Phase 2

Phase 3

Phase 4

Phase 5

Project Administration Existing Conditions Analysis

- •Review existing material
- •Literature Review & Field Research
- •LOS Analysis & Trends

Community
Engagement and
Outreach

- •Stakeholder engagement
- PublicInput.com survey
- Virtual public meetings/workshopsCoordination meetings
- Open Space
 Subcommittee
 meetings

Open Space and Recreation Plan Development

- Goals & Objectives
- Parks, Trails, and Recreation Needs Assessment and Level of Service Analysis
- •Systemwide Plan and Implementation Strategy

Final Plan & Adoption

PUBLIC OUTREACH EFFORTS

PUBLIC INPUT WEBSITE

- LAUNCHED IN SEPTEMBER
- INCLUDES COMMUNITY OPEN SPACE SURVEY
- TO CONTINUE TO BE OPEN THROUGH REMAINDER
 OF PROJECT
- Includes information on project
- ANNOUNCEMENTS





Andover Open Space Plan

Welcome to the Andover Township Open Space Plan website. The Township is developing a new Open Space Plan in 2021 to shape the physical, environmental, and recreational future of the community. The updated Open Space Plan will provide a framework for enhancing the Township's quality of life through improvements to open space and recreational opportunities.

The process will take several months to complete, with a goal to have the plan complete in late 2021.

The Township will be hosting a Community Workshop for the Open Space Plan on Tuesday, October 26 at the Township building. More details can be found on the event flyer here.

We look forward to hearing from you!

in Page Start 9

Park Utilization

n Facility Improvements

Future Open Space

Additional Comments

Who We Are

The Open Space Plan is facilitated by a Steering Committee, comprised of various township representatives from Andover's Environmental Commission and Land Use Board

- Paul Messerschmidt Land Use Board Chairman
- Eric Olsen Environmental Commission
- Suzanne Howell Land Use Board
- . Joshua Osowski Environmental Commission Chairman
- · Patricia Busow Township Administrator

H2M Associates is assisting Andover Township in the development of the Open Space Plan.





Quick guide to using PublicInput.com

Creating an account – You have many choices when participating on the PublicInput.com page. You can choose to sign up with your existing Facebook, Twitter, or Google account, sign up with an email, or choose to participate anonymously.

Taking the survey – You can only take the survey once. Once you've selected an answer, the response is logged, but you can change it if you think a different response is more appropriate. However, once you hit the "Continue" button at the bottom of the page to move on to the next section, you will not be able to change your answer. The survey results will reflect any changes that you do make.

View results - Clicking on this function will display the question results based on everyone who has answered the question thus far.

Making comments – All entered comments will default to being publicy visible. You can modily this setting by clicking on "Hide" under your comment. Note that we will not remove critical or negative comments unless they are defamatory, profane, or off-copic.

ADDITIONAL OUTREACH

- DEPARTMENT HEAD INTERVIEWS
- COORDINATION MEETINGS WITH TOWNSHIP STAFF
- Planning Board and Governing Body meetings
- OPEN SPACE COMMITTEE MEETINGS
- Website and Social Media and promotion of survey

EXISTING CONDITIONS ANALYSIS

FIELD VISIT

- PHOTOGRAPHIC FIELDWORK AND EXPLORATION
- FIELDWORK WILL INFLUENCE RECOMMENDATIONS AND POLICIES
- UPDATE EXISTING DATA WITH FIELDWORK





2011 PERIODIC REEXAMINATION REPORT OF THE MASTER PLAN AND DEVELOPMENT REGULATIONS

Andover Township

Sussex County, New Jersey

May 17, 2011


Prepared by the Andewse Township Land Use Board

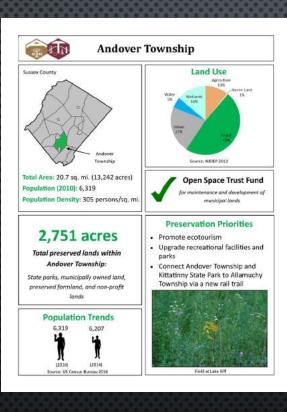
Fastick Assessmen, Inc. 111 Man Steet Hearington, NJ 08820

Prepared By

Charles T. McCounty, FF, (MCF License No. 41-0

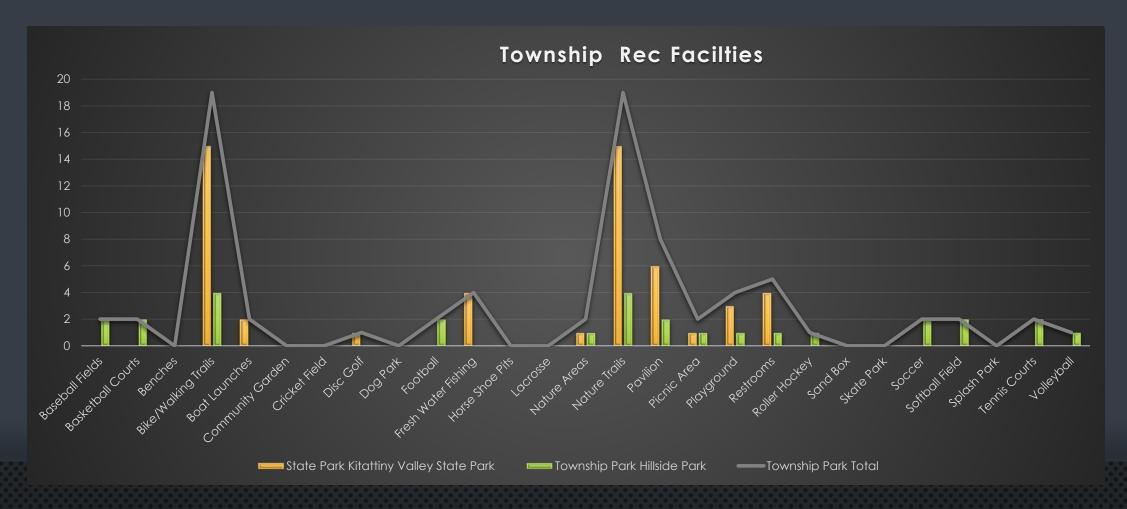
The regard of North agent for two signed and redistripations in POAC, DRG





EXISTING MATERIAL REVIEW

- 2008 OPEN SPACE AND RECREATION PLAN
- 2011 Master Plan Reexamination
- 2016 Sussex County Open Space and Recreation Plan
- ALL OTHER AVAILABLE REPORTS AND INFORMATION PERTAINING TO THE OPEN SPACE PLAN, INCLUDING REGIONAL PLANS AND CURRENT LAW UPDATES



RECREATIONAL FACILITIES



NEXT STEPS

- FINALIZE OPEN SPACE INVENTORY /LOS ANALYSIS
- COMPILATION OF PUBLIC FEEDBACK AND ENGAGEMENT
- DRAFT PLAN DEVELOPMENT
- DRAFT REVIEW WITH SUBCOMMITTEE AND
- ADOPTION HEARING

